
Paragliding







1 KOBARIŠKI STOL

With its setting of high Julian Alps peaks, Kobariški Stol is a paragliding pilot's paradise. Its over 20 km long panoramic ridge tops provide extraordinary opportunities for long cross-country flights and large-scale competitions.

Weather conditions: The ideal conditions are with a very weak general N or NE wind for cross-country flights and a weak SW wind for local flying.

With the general SW wind and thermals, the wind usually intensifies quickly. As the highest takeoff in the Soča Valley, Kobariški Stol is often the only take-off above the inversion layer, providing opportunities for thermal flying.



DESCRIPTION OF TAKE-OFF:

A meadow in the middle of a vast, grassy mountain slope.

Suitable wind direction: SE, S, SW. GPS (dd° mm.mm): N46° 16.36, E13° 28.39. AMSL altitude: 1405 m.

Airspace: Allowed up to 2900 m AMSL. Take-off difficulty level: Easy.

Flying difficulty level: Moderate to demanding (cross-country flights).

Suitable for beginners: Yes, but only in mild conditions.

TAKE-OFF AND VIGNETTE MANAGEMENT:

Društvo Adrenalin phone.: +386 (0)41 953 370 e-mail: info@drustvo-adrenalin.si

www.drustvo-adrenalin.si

Access: 27.6 km by car.



LANDING PLACE KOBARID:

A large meadow on the periphery of Kobarid.

GPS (dd° mm.mm): N46° 14.47, E13° 34.95. AMSL altitude: 230 m. Difficulty level: Easy.









2 KOBALA

Kobala is a popular paragliding and hang gliding take-off, as well as an excellent starting point for long cross-country flights on the southern crest of the Julian Alps and a well-known competition site.

Weather conditions: The best conditions for long cross-country flights are with a very weak general N or E wind. However, the western wind, more suitable for local flying, will normally predominate.



Društvo za prosto letenje Posočje phone.: +386 (0)41 966 367 e-mail: kobala.info@gmail.com www.kobala.si



DESCRIPTION OF TAKE-OFF:

A very large, nicely maintained meadow on the pointed top of the forest-covered Kobala hill. Two take-off directions are possible depending on the direction of the wind.

GPS (dd° mm.mm): N46° 10.86, E13° 46.76. Suitable wind direction: E, SE, SW, W. AMSL altitude: 1080 m.

Airspace: Allowed up to 2900 m AMSL. Take-off difficulty level: Moderate.

Flying difficulty level: Moderate. Suitable for beginners: Yes, but only in mild

Access: 13.6 km by car, right to the take-off area.



LANDING PLACE TOLMIN:

A big meadow located on the flatland by the Soča river.


GPS (dd° mm.mm): N46° 11.09, E13° 43.33.

AMSL altitude: 160 m.

Difficulty level: Easy.







Paragliding










A spacious, nicely maintained clearing in a forest located on the



3 LIJAK

Lijak is one of the most popular flying areas in Slovenia, particularly from autumn to spring when it provides enough thermal activity for enjoyable flying, unlike other take-offs exposed to less sunlight.

Weather conditions: The most favourable flying conditions are with a weak general SW wind. Occasionally, flying is also possible when a weak Bora is blowing higher up in the Vipava Valley, but keep in mind that flying in these conditions is locally restricted and suitable only for highly experienced pilots - not for beginners!



Društvo Polet Nova Gorica www.polet-ng.si



Suitable wind direction: SE, S, SW. AMSL altitude: 585 m. Airspace: Allowed up to 750 m AGL. Take-off difficulty level: Easy.

Flying difficulty level: Easy. Suitable for beginners: Yes.

Access: 11.4 km by car and a 10-15 minute walk.

GPS (dd° mm.mm): N45° 57.81, E13° 43.41.

LANDING PLACE LIVEŠČE:

A large meadow by the main road.

DESCRIPTION OF TAKE-OFF:

sharp edge of the Trnovo plateau.

GPS (dd° mm.mm): N45° 56.84, E13° 42.74. AMSL altitude: 60 m.

Difficulty level: Moderate.





There are several other less popular take-offs in the Emerald Trail area: Mangartsko sedlo above Log pod Mangartom, Kanin, and Planja above the town of Bovec, Srednji vrh - Matajur and Kuk - Livek above the town of Kobarid, and one that is particularly worth mentioning, Kovk above the town of Ajdovščina.

For local characteristics, please refer to local pilots and providers. All other information is available on the information board at the take-off and landing places. More detail and information on the flying areas described here, as well as other Slovenian take-offs, can be found in Paragliding & Hang Gliding Guide Book (www.bigopensky.com).

Remember to purchase a vignette.

As pilots, we are mindful of the environment and each other, follow regulations on the land as well as when flying, fly safely and only in suitable conditions, and leave no trace behind. Enjoy spectacular and safe flying!

112 – Emergency telephone number.

147.800 MHz - Official frequency for paragliding and hang gliding pilots in Slovenia (not for chatting).



N 46° 15' 26"

E 13° 36' 46"

N 46° 09' 54"

E 13° 42' 35"

KAMP KOREN KOBARID****

Camping site

Drežniške Ravne 33, SI – 5222 Kobarid phone.: +386 (0)5 389 13 11, +386 (0)41 371 229

e-mail: info@kamp-koren.si www.kamp-koren.si

ACCOMMODATION AND SERVICES: 70 parcels (210 guests) on a 2-hectare surface area, 6 bungalows (24 + 12 beds), snack bar, trip organization, sport programs, sauna, a store with food, eco products and camping equipment, parking, playground, picnic and fire-lighting area, a surprise for cooking enthusiasts, laundry, car wash, computer, Internet, fax machine, telephone, bike rental, sand volleyball court, bowling, climbing wall (for children and adults). LOCATION: Kobarid, on the left bank of the Soča river.

The Koren camping site is a central paragliding camping site in the upper Soča Valley. We offer all information on take-off and landing places and an update on the flying conditions, as well as organized transport to the takeoff area. Open all year round.





N 46° 10' 51"

E 13° 45' 13"



GOSTIŠČE JELKIN HRAM* Paragliding Centre and Guest house** Drežnica 30, SI – 5222 Kobarid

phone.: +386 (0)5 384 86 10, +386 (0)41 953 370

e-mail: jelkin.hram@siol.net www.jelkin-hram.com

ACCOMMODATION AND SERVICES: 15 rooms, 1 apartment (together 35 beds), restaurant (80 seats), Internet, sauna, massage pool, home kitchen, group meals, guided visits to nearby peaks and first world war remains, bike

LOCATION: Idyllic village Drežnica pod Krnom, at 5 km from Kobarid.

All a paragliding pilot needs is offered in one place! A paragliding test centre, paragliding lessons, tandem flights, weather information, transport to and from the take-off, instructor guidance and consulting. With 20 years of experience, we are trusted by over 20 paragliding schools and clubs from all over the world!



PENZION KOBALA*** Pension

N 45° 56' 30"

E 13° 43' 05"

N 46° 16' 13"

E 13° 36' 39"

Poljubinj 6a, SI - 5220 Tolmin phone.: +386 (0)5 381 01 55 e-mail: penzion.kobala@siol.net, www.penzion-kobala.si

ACCOMMODATION AND SERVICES: 5 rooms, 2 apartments (together 32 beds) with a balcony, wireless Internet connection, hairdryer, satellite television, a safe, 2 restaurants (50 and 35 seats) 2 summer gardens (30 and 25 seats), conference hall (up to 50 persons), outdoor massage pool, motorbike and

LOCATION: In the modern part of Poljubinj, at 1 km from Tolmin.

We are located at the foot of the Kobala take-off and provide our own landing place only 200 m from the boarding house, which facilitates your return after the landing. You can enjoy a nice drink after particularly good flying on our attractive terrace or regain your strength in our outdoor massage pool. We organize transport to the take-off area. We offer discounts for groups and paragliding schools.



FLY ZONE**

Pension

Čiginj 57/g, SI - 5220 Tolmin phone: +386 (0)31 212 286, +386 (0)41 810 999

e-mail: paragliding-adventure@amis.net www.paragliding-adventure.com

ACCOMMODATION AND SERVICES: 8 rooms (18 beds), common-use area with a projector and player, Internet, use of the kitchen area, home ambience, table football, picnic area on a spacious meadow. LOCATION: Čiginj village, at 4 km from Tolmin.

We provide a wide offer for paragliding pilots: organized transport to all take-offs ("parataxi"), individual and group lessons, weather information, and all information on take-off and landing places and an update on the flying conditions. In a case of bad weather we offer an alternative program.



Ozeljan 6, SI – 5261 Šempas phone: +386 (0)5 308 85 57, +386 (0)31 894 694 e-mail: lijak@siol.net www.camplijak.com

ACCOMMODATION AND SERVICES: 35 parcels (100 guests) on a one-hectare surface area, 2 mobile houses open throughout the year (8 + 4 beds), parking, playground, picnic and fire-lighting area, laundry, Wi-fi Internet, fax machine, telephone, bike rental, trip organization, and wine tasting. LOCATION: Ozeljan, at 5 km from Nova Gorica.

The Lijak camping site is located directly under the Lijak take-off. We provide all information on flying and weather conditions, tandem flights, vignettes, parataxi services, and mobile house accommodation. In addition, our guests have the benefit of landing right next to their camping site.









Information:

RDO Smaragdna pot Petra Skalarja 4, SI - 5220 Tolmin phone: +386 (0)5 380 04 86

e-mail: info@emerald-trail.com www.emerald-trail.com

Published by: LTO Sotočje, 2009 • Text: Matevž Gradišek • Photo: Matevž Gradišek, Janko Humar, Janez Pukšič, Suby Lutolf, Miljko Lesjak, Sebastjan Kostadinovič, Jernej Bric, Klavdij Rakušček, Matevž Lenarčič • Maps: Mateja Sirk Fili • Translation: Andreja Ravnik • Design: Ivana Kadivec, Jaka Modic • Print: Gorenjski tisk